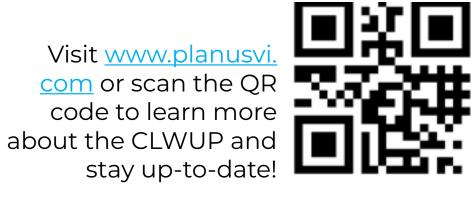
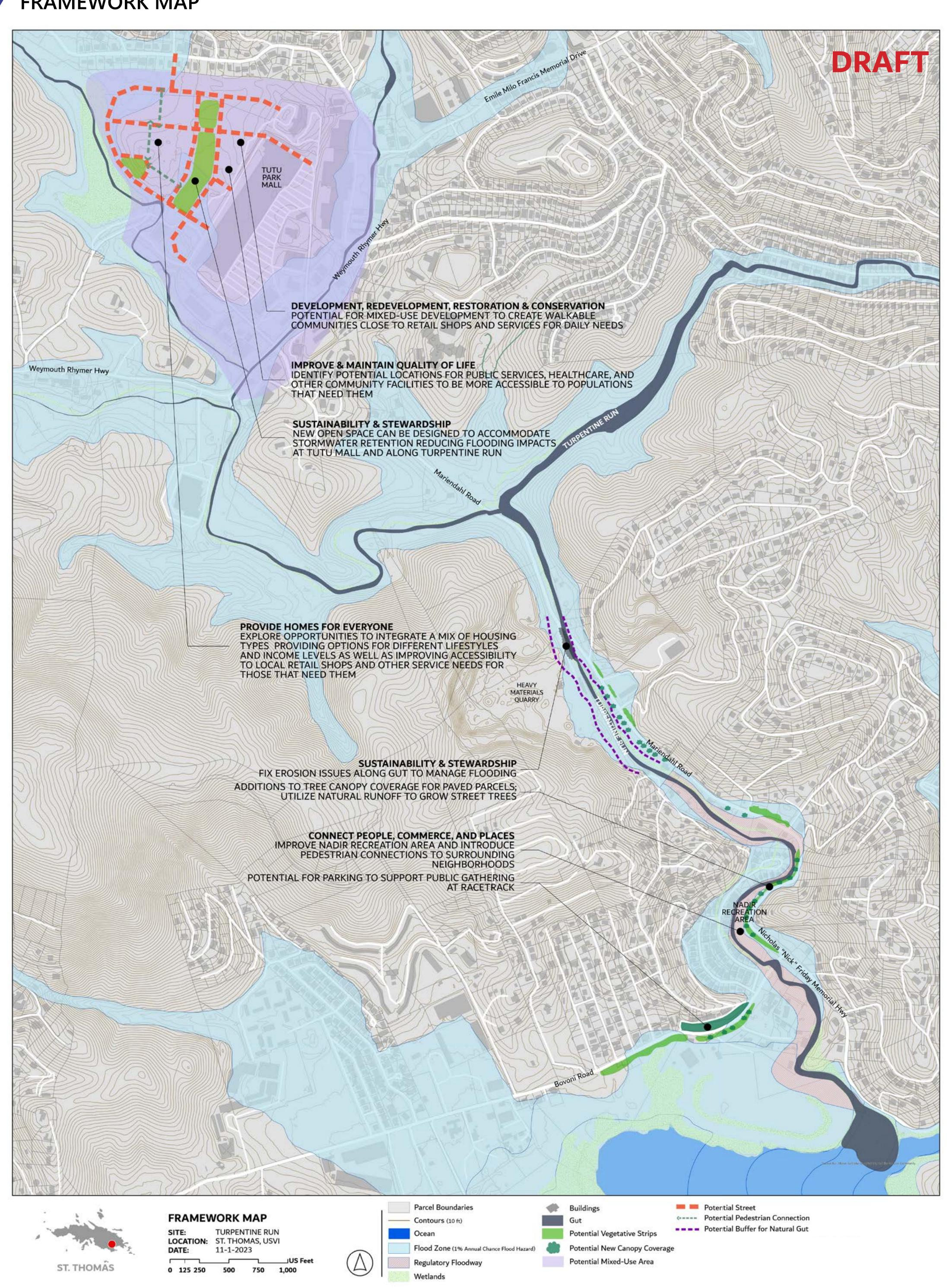
St. Thomas Focus Area:

Turpentine Run & Tutu Mall





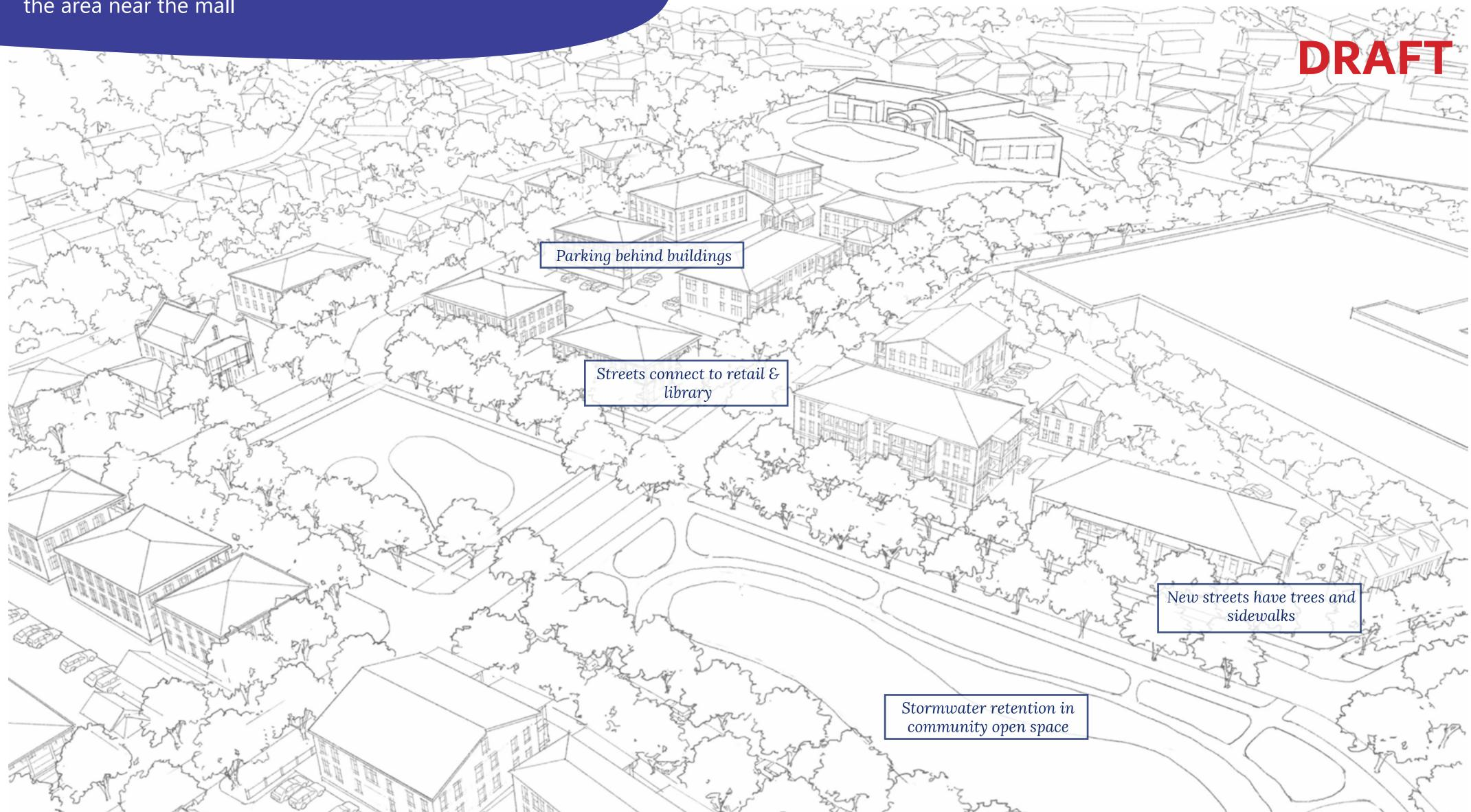
FRAMEWORK MAP



St. Thomas Focus Area: Tutu Park Mall

SKETCHES TO DEMONSTRATE

• Potential for greater connectivity with new development in the area near the mall



What if? Potential Future Conditions near Tutu Park Mall



What if? Potential Mixed-use Neighborhood

St. Thomas Focus Area: Turpentine Run



EXISTING CONDITIONS









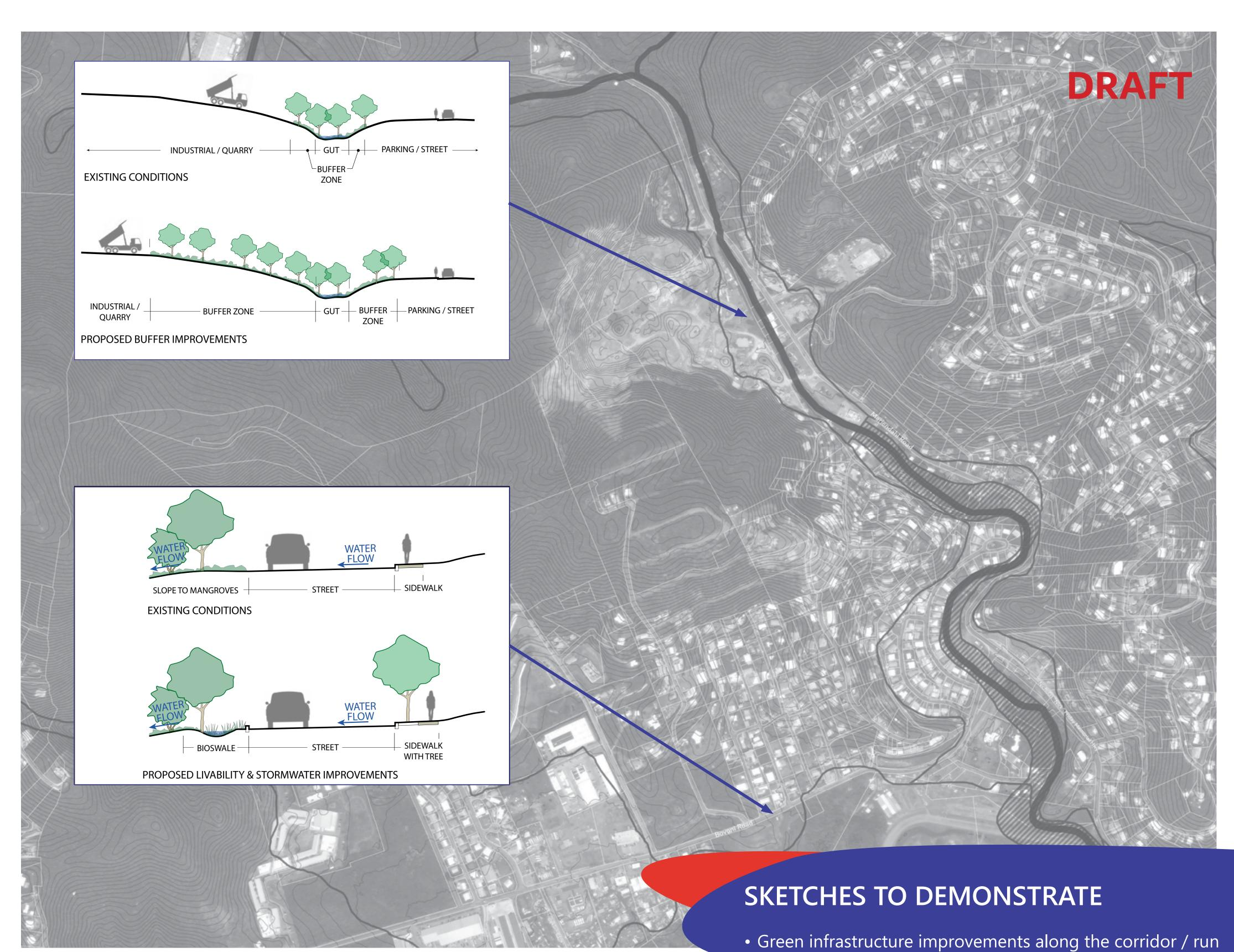












St. Thomas Focus Area: Smith Bay

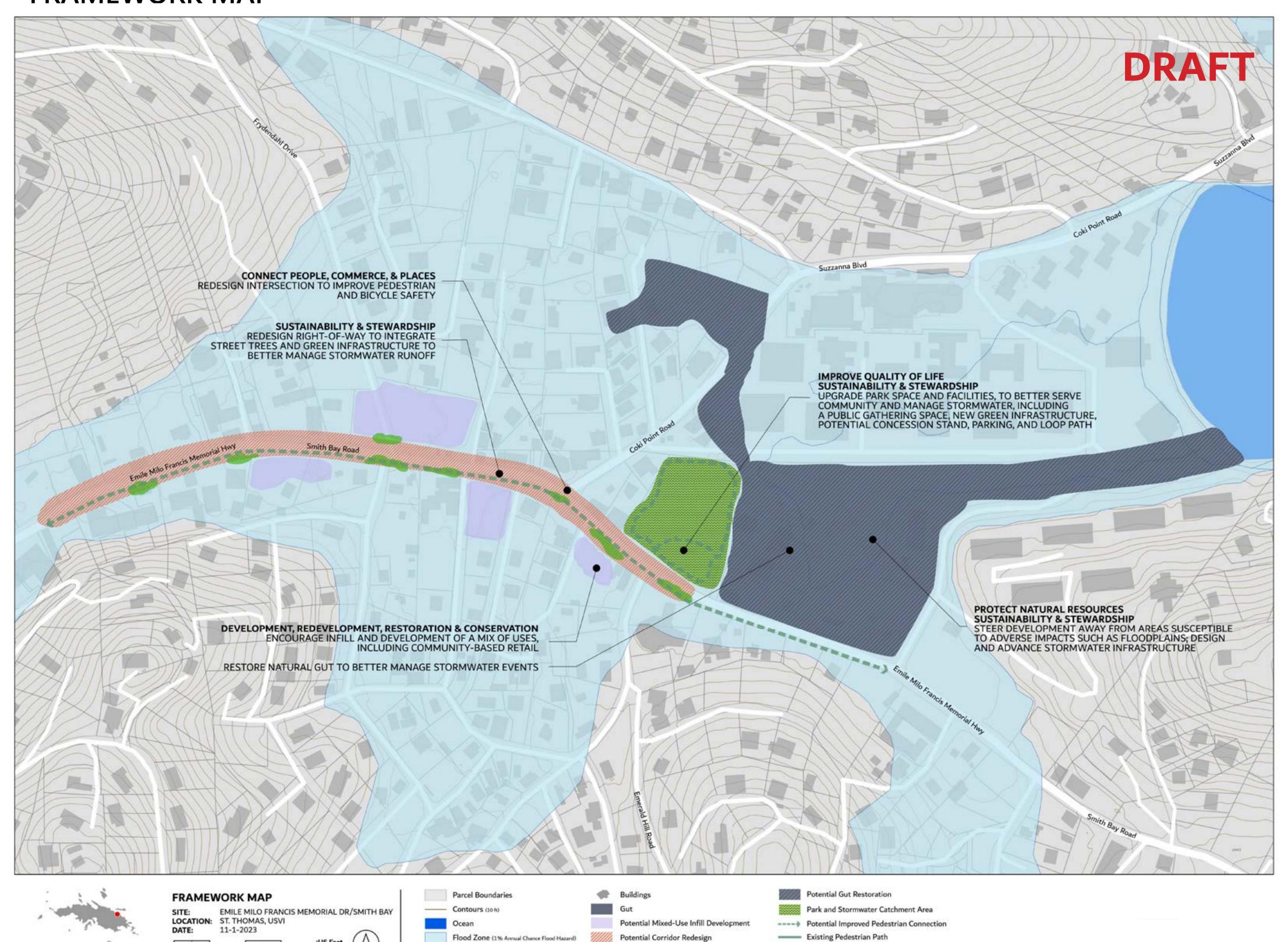


EXISTING CONDITIONS



FRAMEWORK MAP

ST. THOMAS

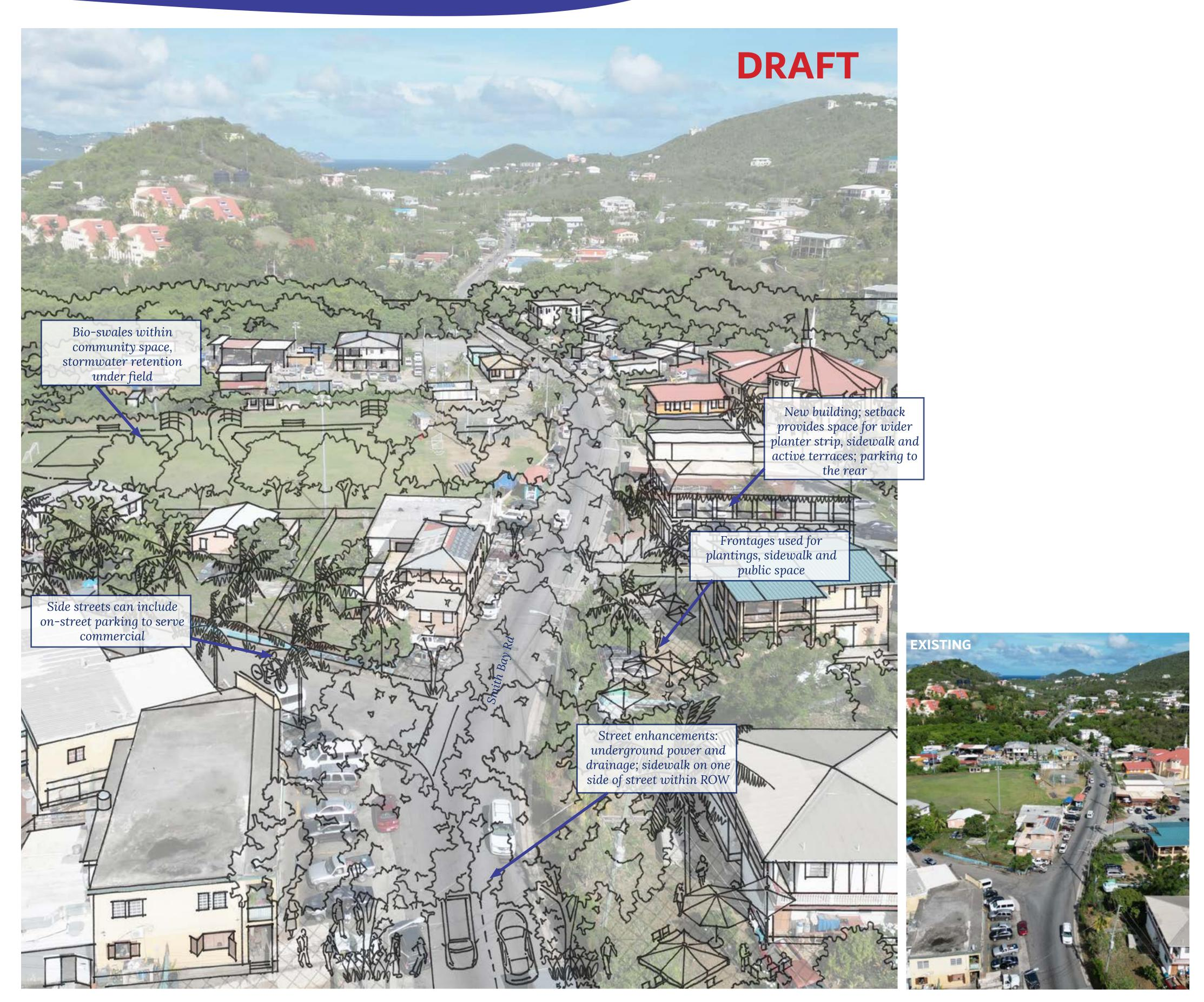


Potential Green Infrastructure Improvement

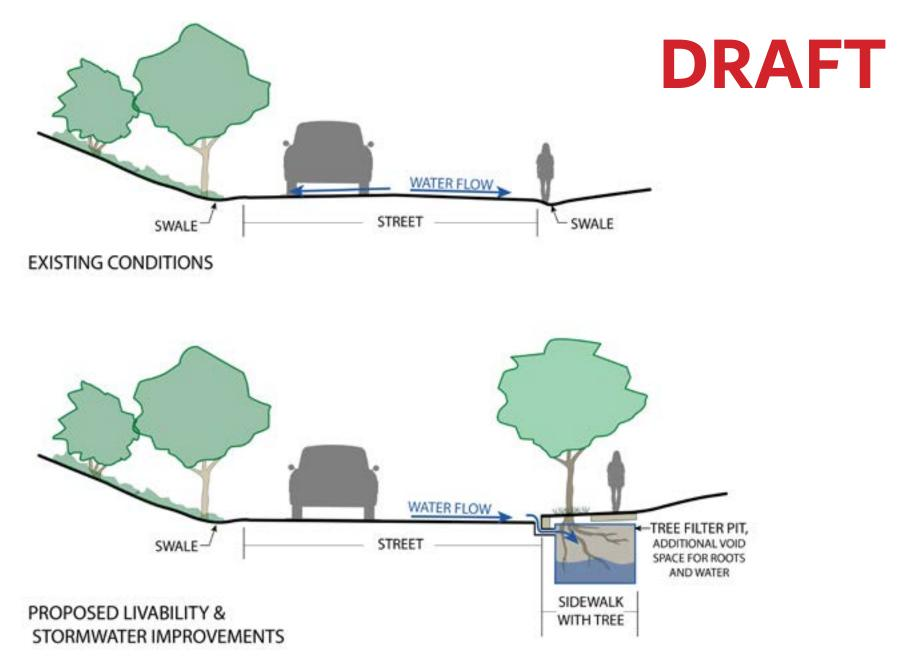
St. Thomas Focus Area: Smith Bay

SKETCHES TO DEMONSTRATE

- Street design to improve drainage and walkability
- Green infrastructure
- New mixed-use buildings along the corridor to serve surrounding neighborhoods



What if? Potential Future Conditions on Smith Bay Rd (Emile Milo Francis Memorial Dr)



Green Infrastructure Concept for Smith Bay Road